#### Alberta

#### A Vision of

# Enterprise Environmental Spatial System (ES)<sup>2</sup> for Supporting Environmental Modelling

"Leadership is the capacity to translate vision into reality." (Warren G. Bennis)

Chiadih Chang, Ph.D., P.Eng., GISP Science, Evaluation & Reporting Policy Division, AESRD

Environmental Modelling Workshop 2013 Edmonton, March 13, 2013





#### Acknowledgements



- Anil Gupta
- Barry Northey
- Brian Sawyer
- Bob Barraclough
- Curt Romaniuk
- Daryl McEwan
- Dave Junor
- Derek Nalder
- Don Page
- Geniene Sabila
- James Greengrass
- Jordan Erker
- Judy Heilman

- Justin Wilkes
- Kelsey Ayton
- Lee George
- Matthew Lynch
- Moses Bitew
- Patrick Vacca
- Phil Mackenzie
- Ray Keller
- Scott Kilborn
- Stuart Cruikshank
- Tom Davis
- Vernon Remesz
- More...



#### **Purposes of the Presentation**

- Share the (ES)<sup>2</sup> vision
- Receive your feedback

Explore future engagement and collaboration opportunities





#### **Presentation Outlines**

- 1. Background
- 2. Challenges
- 3. (ES)<sup>2</sup> vision
- 4. Conceptual demo
- 5. Summary





#### **Presentation Outlines**

- 1. Background
- 2. Challenges
- 3. (ES)<sup>2</sup> vision
- 4. Conceptual demo
- 5. Summary



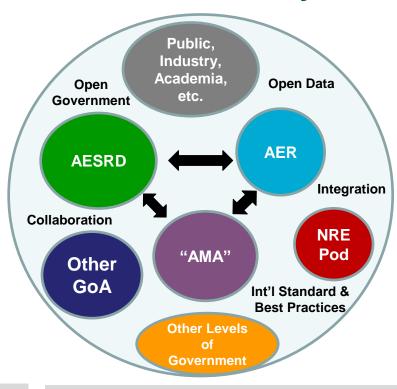


#### Old Paradigm vs. New Reality

#### The Old Paradigm

# Program X Output Output Program Z Output

#### The New Reality



Program-centric with little to no perceived requirement for coordination or alignment between programs or departments.

A "System of Systems" delivering the <u>outcomes</u> of Integrated Resource Management (IRM) and Cumulative Effects Management (CEM).

<sup>\*</sup> Modified based on ESRD draft informatics Program Governance (2013)



#### Data → Information → Knowledge

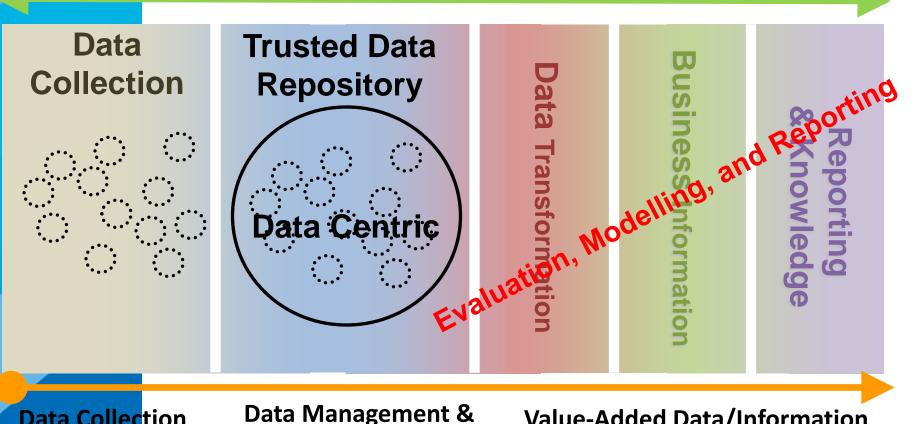
- "We are drowning in data and thirsting for information" (John Naisbitt, Megatrends, 2000)
- 80% of all data contains some reference to geography (Franklin and Hane, 1992)
- Use a GIS to manage, visualize, explore, synthesize, and analyze the spatial data; and turn data into information into knowledge.
- Put the right data/information/knowledge, in the right format, in the right hands, at the right time Informatics.





#### **Enterprise Data Management System (EDMS)** & (ES)<sup>2</sup>

**Governance – Standards, Processes, Open and Security** 



**Data Collection** 

Distribution

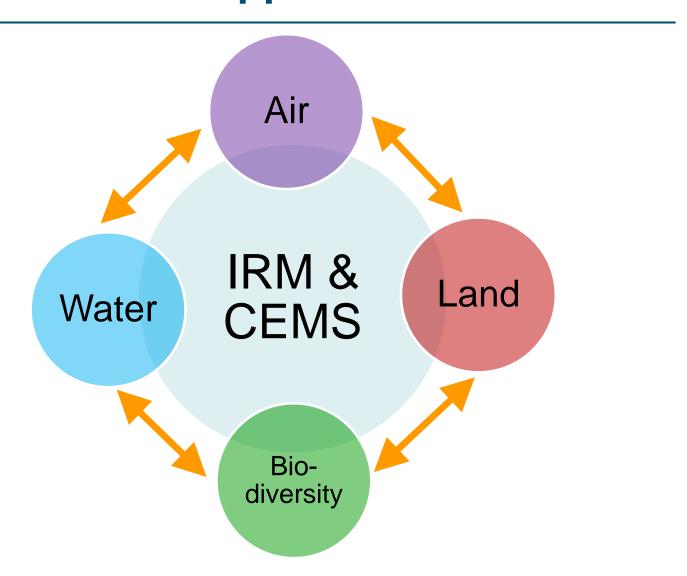
**Value-Added Data/Information** 

**EDMS** 

 $(ES)^2$ 



# Need More Integrated and Collaborative Approach...





#### **Presentation Outlines**

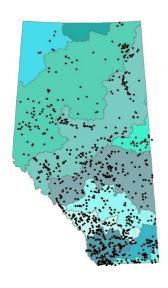
- 1. Background
- 2. Challenges
- 3. (ES)<sup>2</sup> vision
- 4. Conceptual demo
- 5. Summary



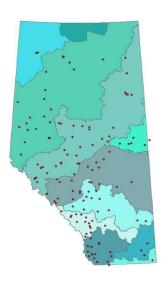


#### **Challenge #1: Data Availability**

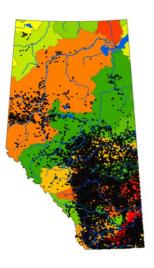
Data are often unavailable or insufficient for the area of interest. We simply cannot afford to monitor everything in everywhere, for example:



1,100 Hydrometric Stations



140 'Suitable' Hydrometric Stations



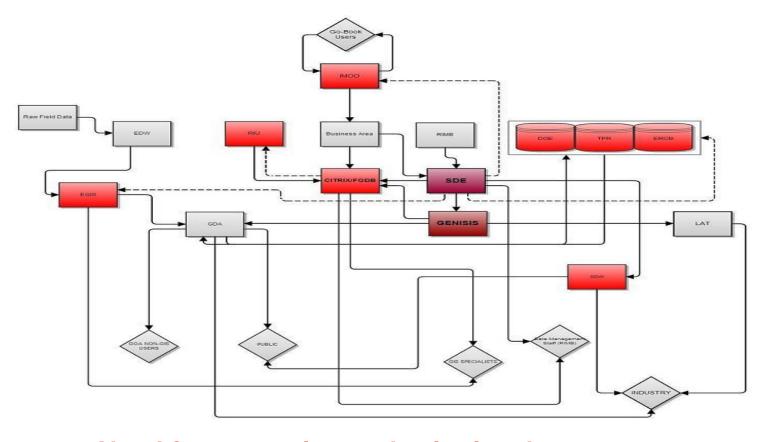
Water
Management
'Challenge'

**Need for environmental modelling** 



## **Challenge #2: Access to Authoritative Data Sources**

The current status of GIS data in ESRD:



Need for accessing authoritative data sources



#### **Challenge #3: Data Preparation**

60 - 80% of the time spent on data analytics projects is spent preparing the data for analysis, which often is:

- Repetitive
- Time consuming
- Laborious
- Costly
- Error prone



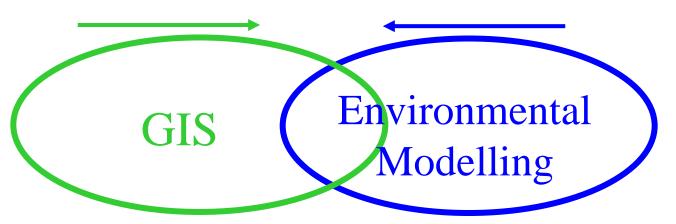
e.g. Watershed Modelling

Need for automation of data preparation



#### **Challenge #4: Integration with GIS**

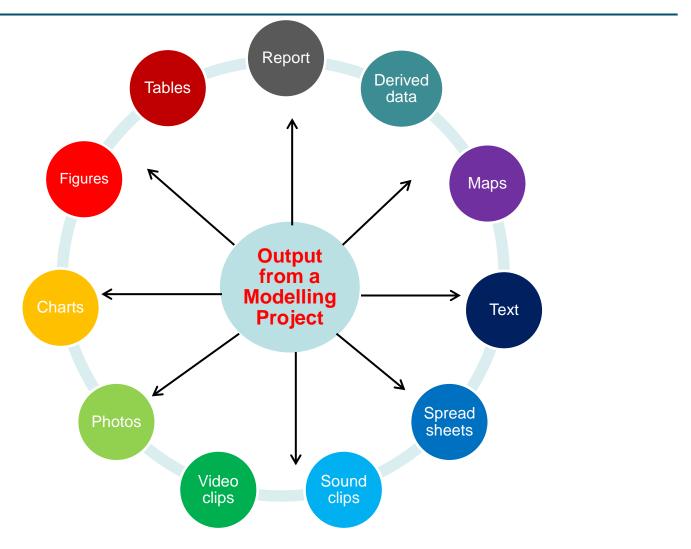
- There are trends in interfacing GIS with predictive water resource models. However, neither technology was initially developed to interact with the other (Martin et al., 2005).
- Lack of integration between spatial and temporal data/information.



**Need for GIS-Modelling Framework** 



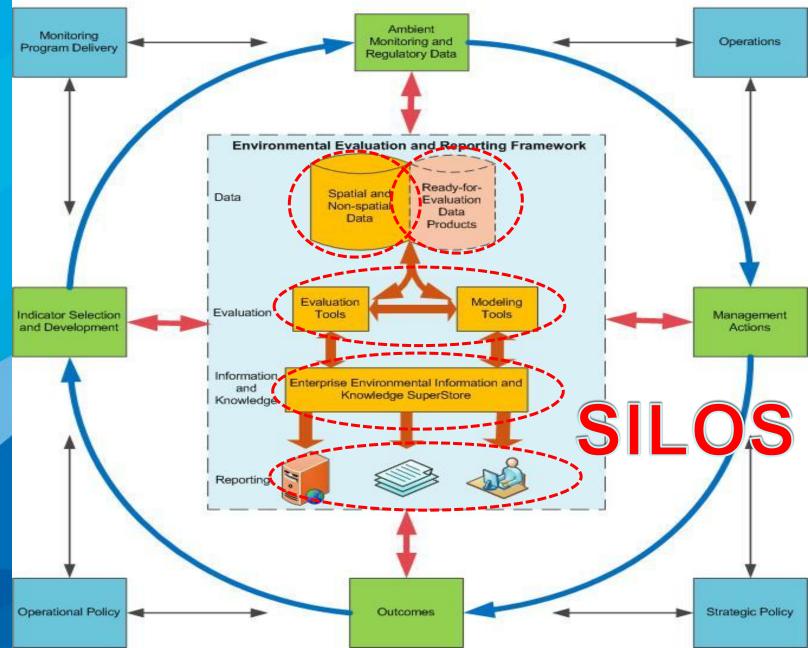
# Challenge #5: Is Information and/or Knowledge Generated from a Project Readily Available/Accessible to Others?



**Need for Information & Knowledge Management** 



#### **Challenge #6: Fragmented Silos**



#### Alberta

#### **Presentation Outlines**


- 1. Background
- 2. Challenges
- 3. (ES)<sup>2</sup> vision
- 4. Conceptual demo
- 5. Summary





# World-Class Monitoring, Evaluation and Reporting (MER)


- 1. Anytime
- 2. Anywhere
- 3. Anyone
- 4. Any devices
- 5. Accurate
- 6. Authoritative
- 7. Automated
- 8. All-inclusive
- 9. Adaptable
- 10. Accountable

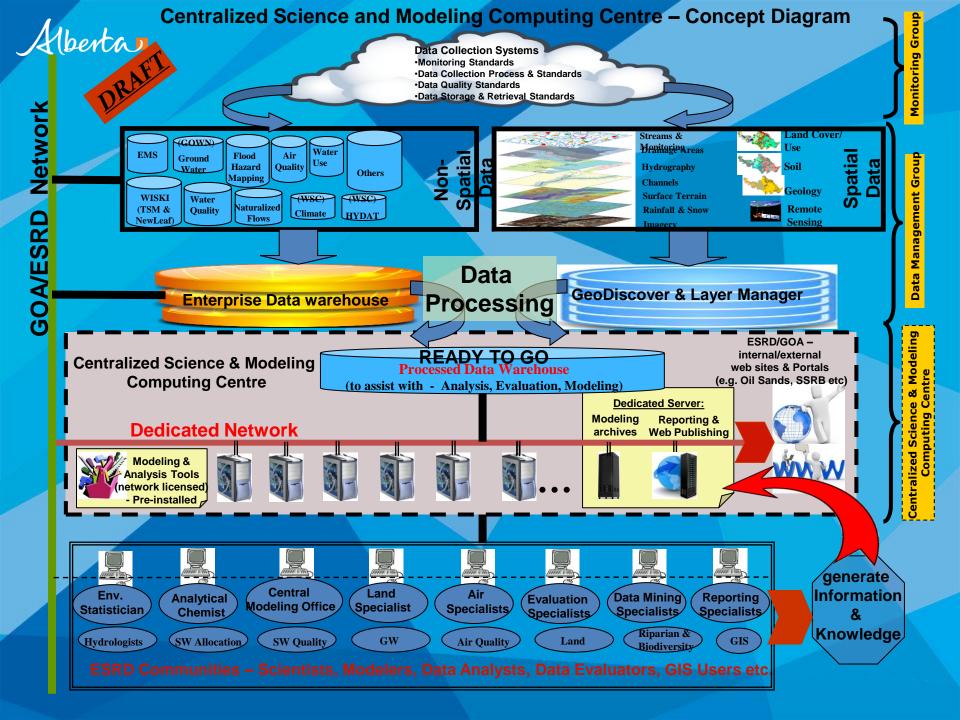




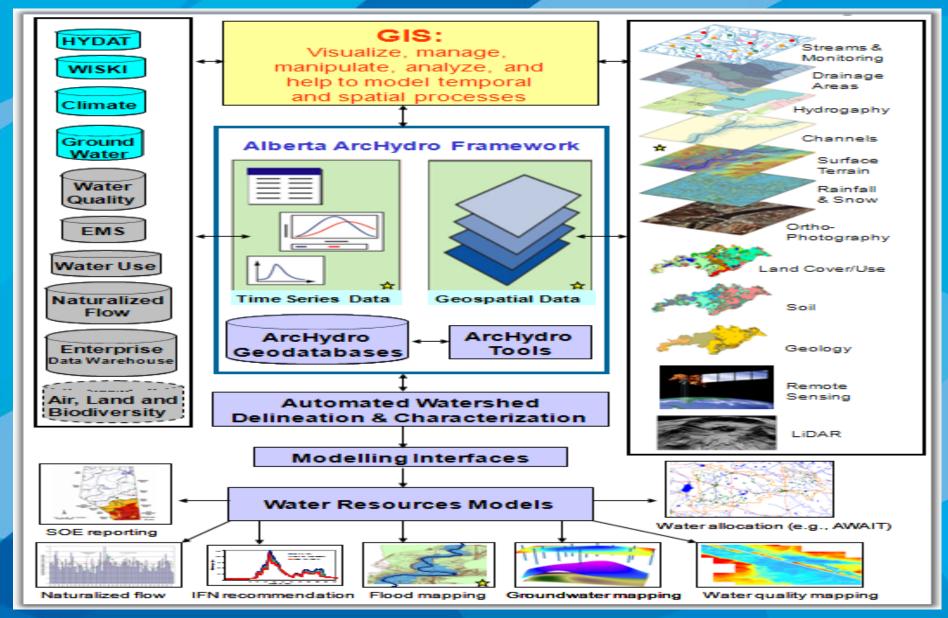
#### Albertan Walk the Talk!





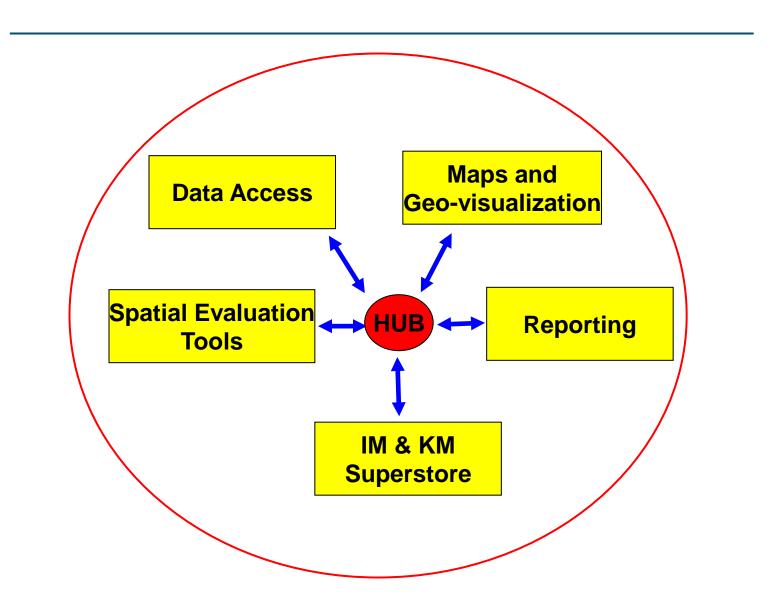


#### Alberta ArcHydro as a Ready-To-Go Data Framework for Water Resource-Related Models



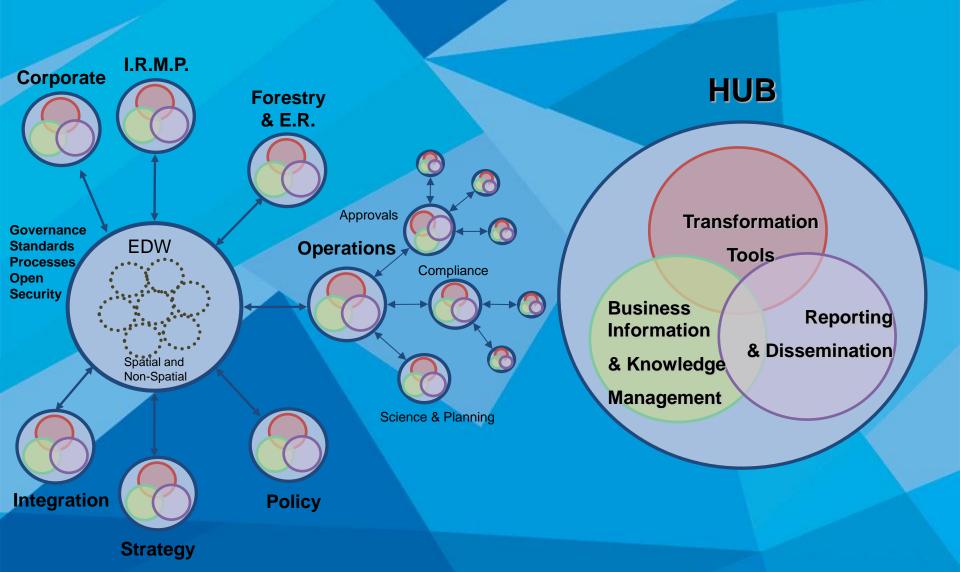


#### Vision of (ES)<sup>2</sup>



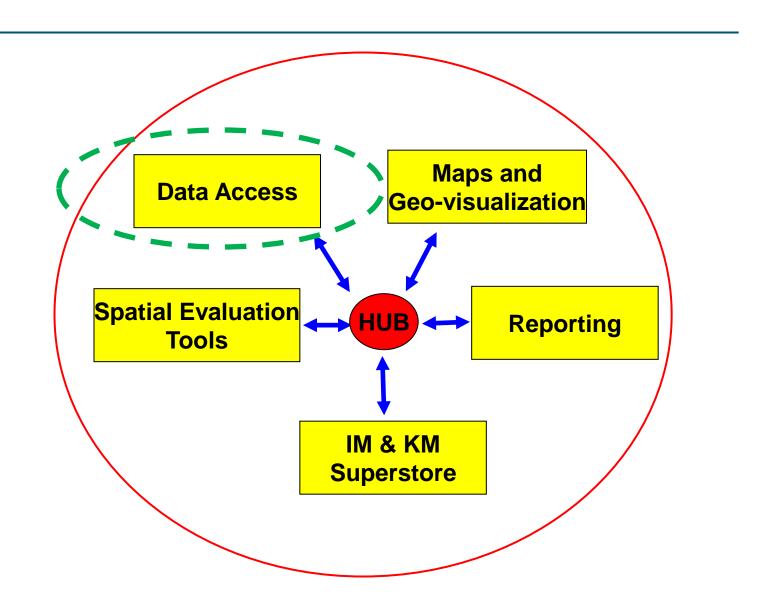


#### (ES)<sup>2</sup> HUB





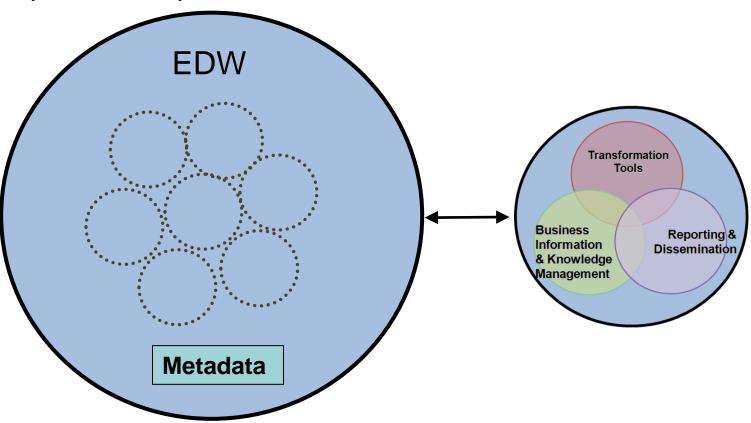
#### Vision of (ES)<sup>2</sup>





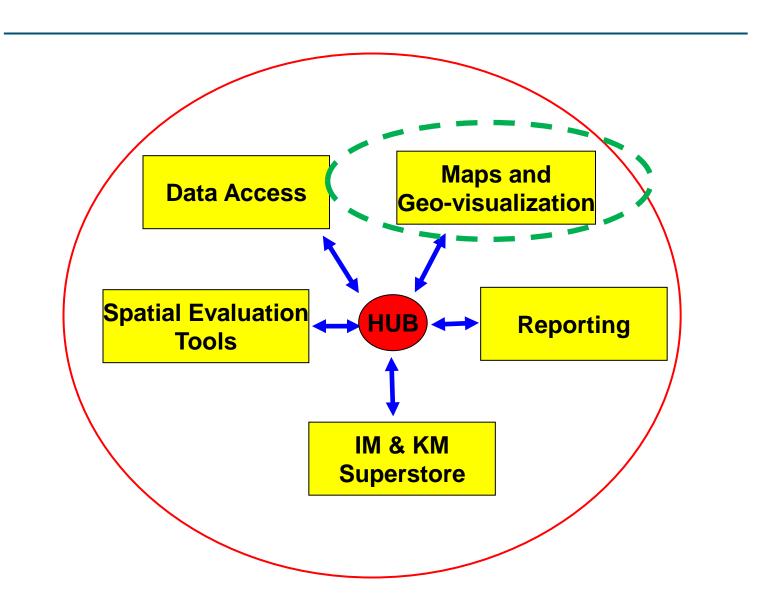
# **Data Access:** Access to all the available data layers from various authoritative sources, including ESRD, GDA, NRE Pod, and partners

Data Centric: Access to Authoritative Data, Spatial and Non-Spatial





#### Vision of (ES)<sup>2</sup>



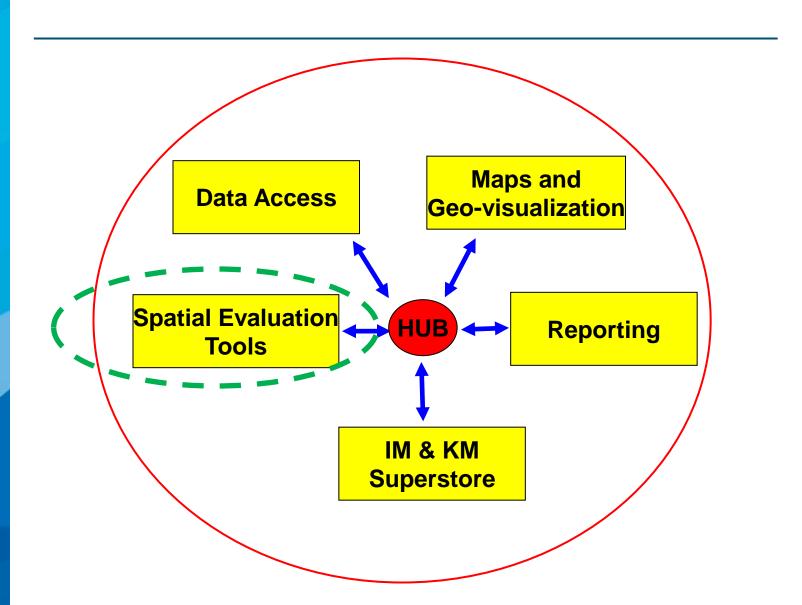


# Map and Geo-visualization: Automation of consistent cartographic, thematic maps at different scales





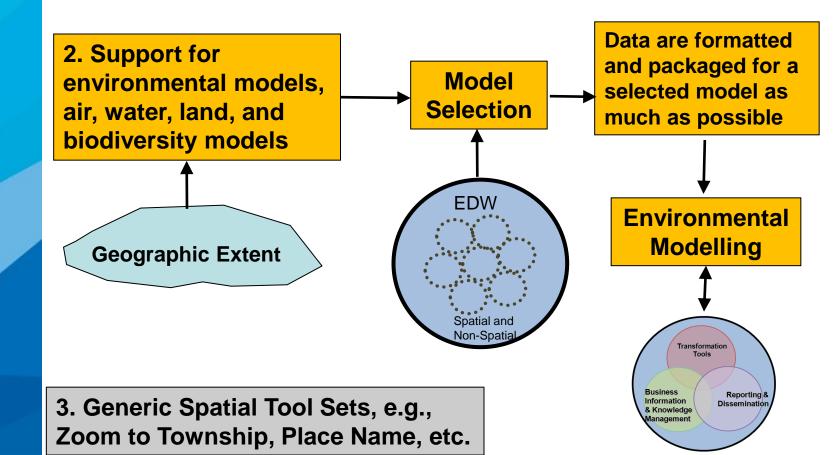
#### Vision of (ES)<sup>2</sup>





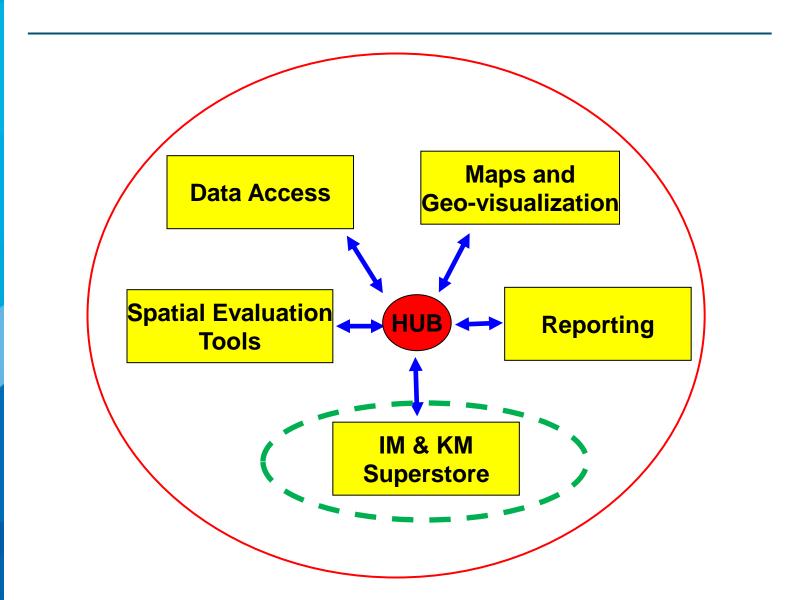
**Spatial Evaluation:** Access to (1) business spatial evaluation applications, (2) support for spatial analytical models, and (3) generic spatial tool sets

1. Business Spatial Evaluation Applications, e.g., AWAIT, Mikisew, WESPAB, etc.





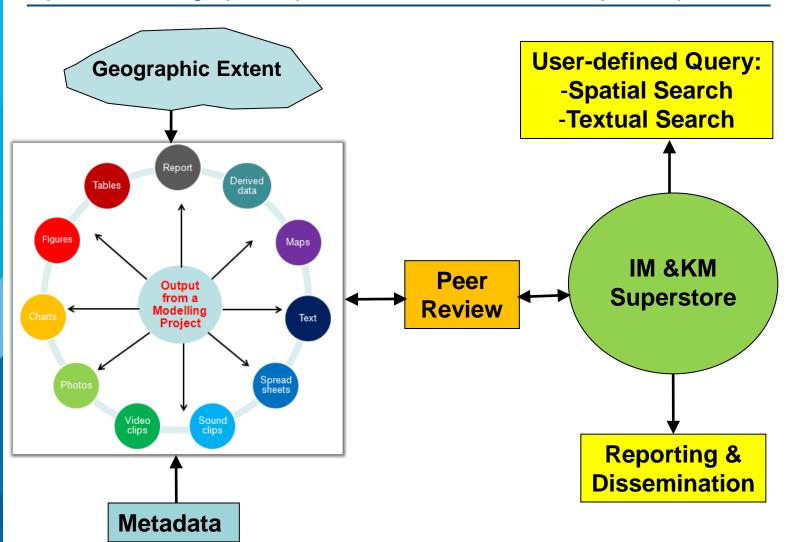
#### Vision of (ES)<sup>2</sup>





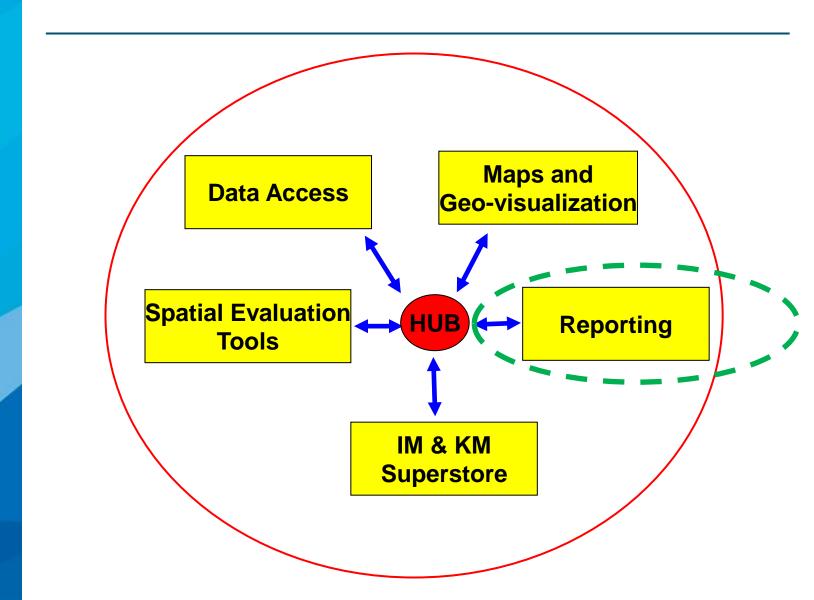
#### IM & KM Superstore: Spatially/Textually-searchable

catalog to manage/store/access project-based derived information and expert knowledge (derived databases, maps, text, reports, spreadsheets, graphics, pictures, audio files, video clips, etc.)



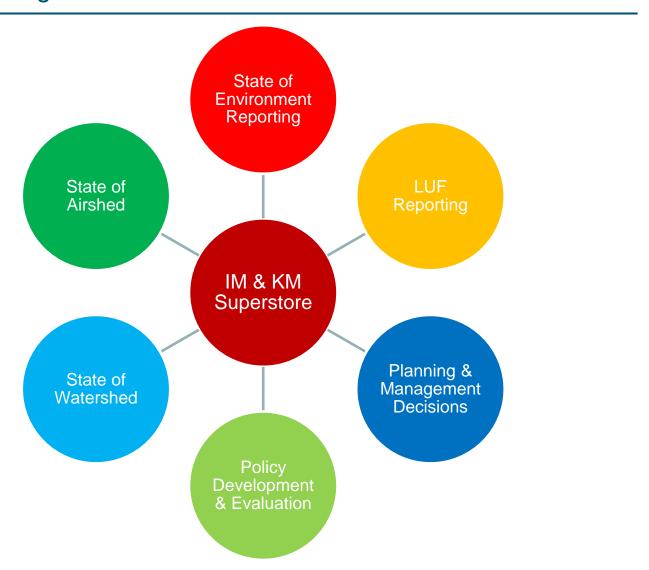


#### Vision of (ES)<sup>2</sup>





**Reporting:** A spatially-searchable, open & transparent reporting system (a Story Teller) with an option for downloading relevant data and information





#### Benefits of (ES)<sup>2</sup>

- Support business processes and management activities within CEMS, IRM, LUF.
- Support scientifically rigorous and defensible data, information and knowledge, i.e., putting the right data/information/knowledge, in the right format, in the right hands, at the right time.
- Support open data.
- Integrate various GIS functions.
- Align with the world-class Monitoring, Evaluation & Reporting vision.
- Support Alberta Monitoring Agency and Alberta Energy Regulator.
- Align with EDMS, including GeoDiscover Alberta.
- Achieve the goal of enterprise GIS (BPIT, 2011).



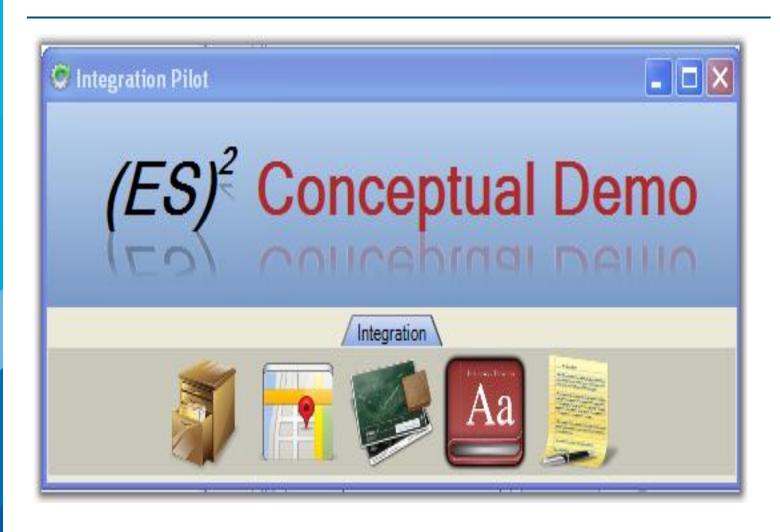
#### **Presentation Outlines**

- 1. Background
- 2. Challenges
- 3. (ES)<sup>2</sup> vision
- 4. Conceptual demo
- 5. Summary





#### **Conceptual Demo**



#### Alberta

#### **Presentation Outlines**

- 1. Background
- 2. Challenges
- 3. (ES)<sup>2</sup> vision
- 4. Conceptual demo
- 5. Summary





#### (ES)<sup>2</sup> Can Make a Difference!

Without (ES)<sup>2</sup>

versus

With (ES)<sup>2</sup>



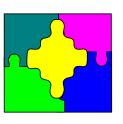


Stressful and frustrated modeler due to inaccessible data/tools and laborious, inconsistent, time-consuming, non-transparent, fragmented, and silo work.

Happy & productive modeler who are making meaningful contributions as a result of an efficient, effective, innovative, timely, informed, open, transparent, and credible enterprise spatial system.



#### **Summary**



- We have a vision to create a world-class Enterprise Environmental Spatial System (ES)<sup>2</sup> for Alberta.
- We are excited and passionate to do the right thing, and we will strive to do it right through a journey of learning (and making mistakes!)
- We need your support and engagement. By working together, we can make a difference!

Alberta

### Thank You!

Q&A, Comments and Discussions



"A journey of a thousand miles begins with a single step. Just do it!"